

Galileo on **Its Own** First Position Fix

MARCO FALCONE, STEFANO BINDA, EDWARD BREEUWER, JÖRG HAHN, ENRICO SPINELLI, FRANCISCO GONZALEZ, GUSTAVO LOPEZ RISUENO, PIETRO GIORDANO, RICHARD SWINDEN, GAETANO GALLUZZO, AND ANDREAS HEDQUIST EUROPEAN SPACE AGENCY

In a milestone for Europe's GNSS program, the European Space Agency reports the first successful 3D position determination using only Galileo satellites.

urope's new age of satellite navigation has passed a historic milestone — the very first determination of a ground location using the four Galileo satellites currently in orbit together with their ground facilities.

This fundamental step confirms the Galileo system works as planned.

This first position fix of longitude, latitude, and altitude took place on the morning of March 12 at the Navigation Laboratory at the European Space Agency's technical heart, the European Space Research and Technology Center (ESTEC), in Noordwijk, the Netherlands. The achieved accuracy of better than 10 meters met expectations, taking into account the limited infrastructure deployed so far. This article describes a moment long awaited by the designers of the Galileo system and includes useful information for any receiver manufacturers intending to use the system for early testing.

Galileo System Status

The status of the deployed Galileo satellite constellation is included in **Table 1**. The Galileo in-orbit validation (IOV) satellites transmit modulated signals on all three carriers E1, E5, and E6. In particular, the composite binary offset carrier (CBOC) signal is broadcasted on E1, meeting the standard agreed with the United States for the interoperability of Galileo and GPS.

The Galileo IOV satellites signal-in-

Satellite	International Designator	SV ID	Orbital Slot	Launch Date	End In-Orbit Commissioning Date	Clock
GSAT0101/IOV PFM	11060A	11	B05	21.10.2011	25.04.2012	PHM
GSAT0102/IOV FM2	11060B	12	B06	21.10.2011	25.04.2012	PHM
GSAT0103/IOV FM3	1255A	19	C04	12.10.2012	On-going	PHM
GSAT0104/IOV FM4	1255B	20	C05	12.10.2012	On-going	PHM

 TABLE 1. Deployment Status Note: Two types of clocks on board: PHM = Passive Hydrogen Maser, RAFS =

 Rubidium Atomic Frequency Standard

ESA

space data channels transmit navigation messages for all types of services: F/NAV corresponding to the Open Service, I/NAV corresponding to the Safety of Life, and G/NAV corresponding to the Public Regulated Service.

In the current configuration, the navigation message signal flags are set as follows:

- Signal Health Status (SHS) Flag set to "Signal component currently in test," given that validation testing is still under way
- Data Validity Status (DVS) Flag set to "Nominal" or "Working Without Guarantee" depending on when navigation data batches are updated on-board the satellites.

Note that the SHS and DVS flags are used by receivers to determine whether or not satellite range measurements and associated navigation data can be included as valid input to the position/velocity/time (PVT) algorithm: whenever SHS is set to "Signal component currently in test" or DVS is set to "working without guarantee," the signals from the associated satellite will be excluded from the nominal PVT algorithm.

In the coming months, the messages will be further elaborated to define the "offset" between Galileo System Time and Coordinated Universal Time (UTC), enabling Galileo to be relied on for precision timing applications, as well as the Galileo to GPS Time Offset, ensuring interoperability with GPS. In addition, the ionospheric and broadcast group delay parameters for single-frequency users will be transmitted at a later stage.

Galileo Constellation Visibility

The position fix achievement and its performance depend on the time of the test and on the location of the receivers. The location selected for the position fix is ESA/ESTEC in Noordwijk, home of the ESA's Galileo Project Office. The activation of the navigation message generation was decided to be March 12, 2013.

With only four satellites for the time being, the complete Galileo constellation is presently visible at the same time for a maximum two to three hours daily. The focus of the demonstration campaign has been on the horizontal and vertical position fixes, with priority on the horizontal domain.

The evolution of the *dilution of precision* (DOP) is plotted versus time in **Figure 1**. As can be observed, the best time interval is between 10:00h and 11:00h UTC with a DOP value below 4. At the beginning of this time window, the global map of the horizontal DOP is depicted in **Figure 2**.

The skyplot of the Galileo satellites is presented in **Figure 3** showing FM3 (E19) with high elevation, and PFM (E11), FM2 (E12), and FM4 (E20) with an elevation higher than 20 degrees.

Galileo Test User Receivers

A variety of test user receivers (TURs) were developed in order to assess the performance of the Galileo system from the user point of view and are key tools in its forthcoming validation. The receivers have been built in a more complex, configurable way than a typical navigation receiver in order to represent a wide range of users.

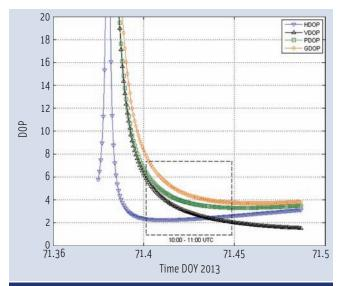


FIGURE 1 Galileo dilution of precision from ESTEC, March 12, 2013.

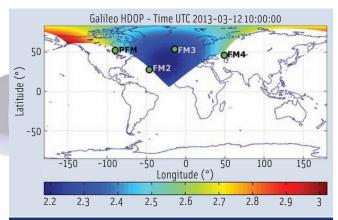


FIGURE 2 Galileo horizontal dilution of precision global map computed by the ESA/ESTEC Time and Geodetic Validation Facility (TGVF) at 10:00:00 UTC, March 12, 2013

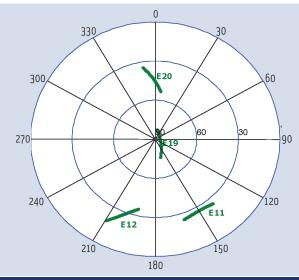
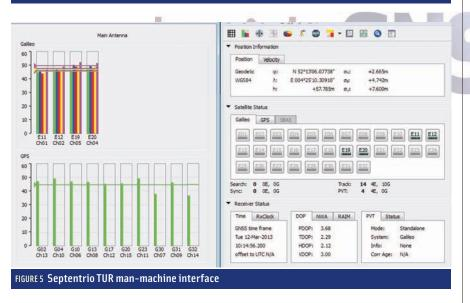


FIGURE 3 Skyplot ESTEC Noordwijk March 12, 2013 10:00-11:00 UTC

GALILEO ON ITS OWN

Receiver Class						Frequent	cy 1		Frequent	:y 2
Antenna Type	High-End			Sat. Used	CN0 (dBHz)	Status	Validity	CN0 [dBHz]	Status	Validity
Reference Timing	External 10 MHz		SV1	no						
IF Source	RFIF Board		SV 2	no						
User Application	FX = Fixed		SV 3	no						
SAR Beacon ID	0		SV 4	no						
Frequency 1	L1bc		SV5	no						
Frequency 2	E5a		SV6	no						
Station ID			SV7	no						
CM State			SV 8	no						
L1/E6 CM Mode	OPER			no						
E5 CM Mode	OPER		SV 10							
CM Local Time [s]	60625.656		SV 11		41.20	TRACK	guaranteed		TRACK	guaranteed
And the second			SV 12		45.10	TRACK	guaranteed	48.20	TRACK	guaranteed
Navigation Solution			SV 13							
Solution Mode	3DT		SV 14 SV 15							
PVT Frequency	10 Hz		SV 15							
Frequency Mode	Dual Frequency		SV 10							
N. Used Satellite	4		SV 18							
N. Visible Satellite	4		SV 19	10.7	46.00	TRACK	guaranteed	50.10	TRACK	quaranteed
N. Tracked Satellite	4		SV 20		47.50	TRACK	guaranteed		TRACK	guaranteed
GDOP	5.145		SV 21		47.50	TRACK	guaranteeu	40.00	moon	guaranteet
PVAT			SV 22							
Validity	and more street		SV 23							
Solution Time	not guaranteed Tue 12/03/2013 9:58:55.635		SV 24	no						
			SV 25	no						
Latitude (deg) Longitude (deg)	52" 13" 6" 4" 25' 10"	in the second	SV 26	no						
Height (m)	4° 25' 10" 52.349	Position	SV 27	no						
	52.545	-	SV 28	no						
North (m/s)	0.006	dty .	SV 29	no						
East [m/s]	-0.003	Velocity	SV 30	no						
Down (m/s)	0.002		SV 31							
North [m/s2]	0.002	5	SV 32							
East [m/s2]	0.021		SV 33							
Down [m/s2]	0.017	-	SV 34	no						

FIGURE 4 Thales Avionics TUR man-machine interface



Consortia led by Thales Avionics and Septentrio, respectively, have supplied test user receivers in both navigation and PRS (Public Regulated Service) versions. The receivers are shown in accompanying photos.

In order to cover the first position-fix test, a set-up with several Galileo TURs was arranged at the ESA Radionavigation Laboratory. In parallel to the setup deployed in the ESTEC Navigation Laboratory, a TUR was mounted in a van and a mobile test performed in the urban area of Leiden, The Netherlands, showing similar performance.

Results

The first PVT determination was achieved with all test user receivers. **Figures 4** and **5** show screenshots of the PVT solutions produced by the Thales Avionics and Septentrio TURs, respectively.

Figure 6 and **Figure 7** show the horizontal and vertical accuracy for the position computed by Galileo E1-E5a



Septentrio Galileo navigation-only test user receiver



View of the Thales Avionics Galileo navigation-only test user receiver

dual-frequency receiver. The precision of the position estimation is shown to be within expected boundaries (horizontal standard deviation around 1.5 meters and vertical standard deviation around 1.7 meters) and proves the quality of the transmitted Signal in Space (SIS).

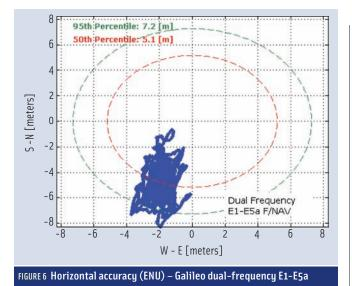
System Performance Monitoring

Independent monitoring from the Galileo system infrastructure is provided by the Galileo Performance Center hosting the Time and Geodetic Validation Facility (TGVF) at ESA/ESTEC.

The TGVF is supported by a network of sensor stations deployed worldwide and able to receive Galileo and GPS signals and perform an accurate estimation of the satellite orbit and clock errors.

The TUR results provided previously in this article correspond to a real-time processing. The TGVF has also computed the position off-line to be used as reference, as seen in **Figure 8**.

In general, the accuracy is as expected, considering the effect of the local Galileo constellation geometry (or DOP) and the expected signal-in-space ranging error (SISRE) with the limited ground infrastructure. Accuracy is similar to the previous results shown for the TURs.



Future Plans

In the next month ESA will conduct IOV testing. This is an intermediate step in the Galileo system deployment aiming to confirm that the overall performance can be met before completing the full deployment of the constellation and the ground segment. The results shown on March 12 meet expectations, taking into account the limited infrastructure deployed at this stage, and demonstrate that the Galileo system works.

The validation will continue throughout this year, aiming to complete full performance characterization by the end of 2013. With the validation testing activities under way, users might still experience breaks in the content of the navigation messages being broadcast.

With only four satellites for the time being, the present Galileo constellation is visible at the same time for a maximum two to three hours daily. This frequency will increase as more satellites join them, along with extra ground stations coming online, for Galileo's early services to start at the end of 2014.

Acknowledgments

The Galileo First Position Fix is the result of a collective effort from all European industries that have been involved in the Galileo In-Orbit Validation Phase.

The authors would like to thank the consortia in charge of the procurement of the Galileo space segment and ground segment infrastructure, namely, EADS Astrium GmbH (D) and its subcontractors, in charge of the development of the four IOV spacecraft; EADS Astrium Ltd (UK) and its subcontractors, in charge of the Ground Control Segment; Thales Alenia Space (F) and its subcontractors, in charge of the Ground Mission Segment; and British Telecom (B) in charge of the Ground Data Dissemination Network.

The Galileo position fix is part of the system integration and verification activities coordinated by an industrial consortium led by Thales Alenia Space (I). The operations at the Galileo Control Centers and the remote stations have been conducted by an industrial consortium led by Space Opal, a joint subsidiary of DLR (D) and Telespazio (I).

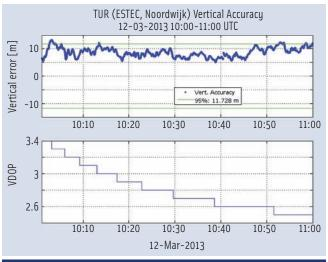
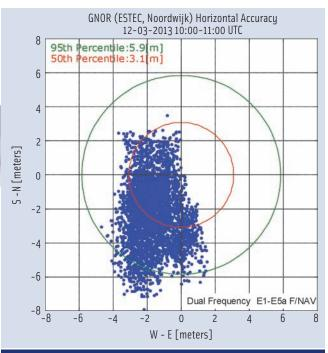


FIGURE 7 Vertical accuracy (ENU) – Galileo dual-frequency E1-E5a



 ${\sf FIGURE\,8}$ ESTEC offline positioning results using the navigation message from the E1-E5a signal-In-space

The test user receivers that have been used to compute the position have been developed by Septentrio (B) and Thales Avionics Space (F). The Timing and Geodetic Validation Facility for monitoring the performance of the broadcasted navigation message was developed by a consortium led by Thales Alenia Space (F) with the support from national time and geodetic laboratories in Italy, Germany, Switzerland, and France.

The definition phase and the development and in-orbit validation phase (IOV) of the Galileo program were carried out by ESA and co-funded by ESA and the European Community.

The Galileo full operational capability phase is managed and fully funded by the European Commission. The European Galileo On Its Own continued on page 71

GALILEO ON ITS OWN

Galileo On Its Own continued from page 53 Commission and ESA have signed a delegation agreement by which ESA acts as design and procurement agent on behalf of the European Commission.

Authors



Marco Falcone is the system manager in the Galileo Project Office at the European Space Agency, European Space Research and Technology Center (ESA ESTEC), The Netherlands



Stefano Binda is the system engineer in the Galileo Project Office at ESA ESTEC. He holds a master's degree in aeronautical engineering from the Polytechnic of

Milan, Italy. He is the test director for the navigation message generation activity.



Edward Breeuwer is the system integration and verification manager in the Galileo Project Office at ESA ESTEC, responsible for the organization and coordination of all testing activities at system level, which includes the satellites, the ground segments and the user receivers. As an element of this, the generation of the first position fix has been a major milestone.



Jörg Hahn is the Galileo system engineering manager in the Galileo Project Office at ESA ESTEC.



Enrico Spinelli is the Galileo system performance verification engineer in the Galileo Project Office at ESA ESTEC. He is involved in determining the preconditions and the actual ground based activities leading to the gen-

eration and dissemination of the navigation message for the first GALILEO position fix.



Francisco Gonzalez is the navigation performance engineer in the Galileo Project office at ESA ESTEC, The Netherlands. He is in charge of the development of the

navigation algorithm used to compute the PVT solution at ESTEC and the reference to be used for assessing the quality of the navigation message.





Gustavo Lopez Risueno is a radio navigation engineer in the radio navigation section of the Technical Directorate at ESA ESTEC. He is in charge of the verification of the end user performance.



receivers and in the analysis of their performance.



Richard Swinden, Gaetano Galluzzo and Andreas Hedquist are the TGVF operations engineers at ESA ESTEC providing worldwide monitoring of the Galileo System performance.



The European Navigation Conference April 23–25 Vienna, Austria



The European Navigation Conference 2013 will be hosted by the Austrian Institute of Navigation (OVN) and takes place from 23-25 April 2013 in Vienna, Austria.



Navigation - Expanding our Horizons!

Keynote speeches

Paul Weissenberg (EC, Deputy Director-General of DG Enterprise and Industry)

Didier Faivre (ESA Director of the Galileo Programme and Navigation-related Activities)

Carlo des Dorides (GSA Executive Director)

23-25 April 2013 - Vienna, Austria

www.enc2013.org

ENC 2013 - APRIL 23 - 25 Vienna, Austria

Contact

e-mail office@enc2013.org www www.enc2013.org