
FIRST POSITION FIX



India's regional navigation constellation, IRNSS, has demonstrated independent three-dimensional position determination for the first time using a combination of geostationary and geosynchronous satellites now in orbit. Earlier this year, IRNSS reference receivers and user receivers demonstrated a positioning accuracy of 10–15 meters, as per the design objectives for four satellites. Since then, position fixes using stand-alone IRNSS receivers have been possible with an accuracy of better than 15 meters for a minimum of 18 hours in a day over India as the result of the continuous visibility of GEO/GSO satellites to the system's ground segment. The navigation software team from the Indian Space Research Organization describes this achievement.



he Indian Regional Navigation Satellite System (IRNSS) is an Indian Space Research Organisation (ISRO) initiative to build an independent satellite navigation system that provides precise position, velocity, and time (PVT) to users across the Indian region.

The primary objective of IRNSS is to achieve position accuracy of 20 meters (2σ) for dual-frequency users over India and the primary service area (a region

Successful Proof-of-Concept Demonstration **First Position Fix with IRNSS**

A. S. GANESHAN, S. C. RATNAKARA, NIRMALA SRINIVASAN, BABU RAJARAM, NEETHA TIRMAL, KARTIK ANBALAGAN

INDIAN SPACE RESEARCH ORGANISATION

extending to about 1,500 kilometers or 930 miles).

The first IRNSS satellite was launched on July 1, 2013, the second on April 4, 2014, and the third on October 16, 2014. Following these launches, the fourth IRNSS satellite, IRNSS-1D, was successfully placed in orbit on March 28 of this year.

After the completion of in-orbit tests and initial experiments, the satellite was declared operational on May 18, 2015, and began transmitting signals along with the other three satellites (IRNSS-1A, -1B, and -1C). Out of these four satellites, IRNSS-1C is a GEO; the other three are GSOs.

The first IRNSS position fix providing longitude, latitude, and altitude took place on the morning of April 30, 2015. This article describes the IRNSS design, operation, and initial positioning results.

IRNSS Overview

Seven satellites will comprise the IRNSS space segment in its full configuration: three geostationary satellites (GEOs) (with longitude crossings at 32.5° E, 83° E, and 131.5° E) and four geosynchronous satellites (GSOs) with an inclination of 29 degrees (two each at 55° E and 111.75° E longitude crossings).

The satellites are basically configured around ISRO's I-1K spacecraft bus and carry navigation payloads that transmit on L5 (1164.45–1188.45 MHz) and S (2483.5–2500 MHz) bands. In addition to a highly accurate rubidium atomic clock and other bus systems, the payload includes a CDMA transponder for twoway ranging to facilitate accurate orbit determination as well as a corner cube retroreflector that enables laser ranging.

IRNSS is supported by a ground segment with facilities located in various parts of the country: IRNSS Range and Integrity Monitoring Stations (IRIMS, one-way ranging stations), IRNSS CDMA ranging stations (IRCDRs, twoway ranging stations), an IRNSS Timing Center (IRNWT), the Spacecraft Control Facility (SCF), and the IRNSS Navigation Center (INC), which houses the Central Processing Facility or CPF. **Figure 1** shows the overall IRNSS architecture.

The IRNSS user segment includes:

- a dual-frequency IRNSS receiver capable of receiving navigation signals in L5 and S band frequencies, which computes user position solutions for the IRNSS Restricted Service (RS) and Standard Positioning Service (SPS)
- a single-frequency receiver for Standard Positioning Service (SPS)–L5/Sband
- a GNSS receiver compatible with IRNSS, GPS, GLONASS, and Galileo.

The IRNSS Signal-in-Space Interface Control Document (ICD) for the SPS is already hosted online in the public domain <http://irnss.isro.gov.in/> and provides the technical details about the SPS signal, data structure, and user algorithms.

Navigation Service through IRNSS

IRNSS PVT is provided through the satellites' broadcast of primary and secondary navigation parameters in four subframes. The CPF residing at the INC is responsible for monitoring, generating, and uploading navigation data to the IRNSS satellites.

IRNSS has adopted a new, unique hybrid data structure with four subframes in its navigation messages. This data structure blends fixed format (Subframes 1 and 2 with the primary parameters — clock terms, time, and ephemeris required for a position fix) and flexible format messages (Subframes 3 and 4 with the secondary parameters: ionospheric grid parameters, text messages, differential corrections, and so forth).

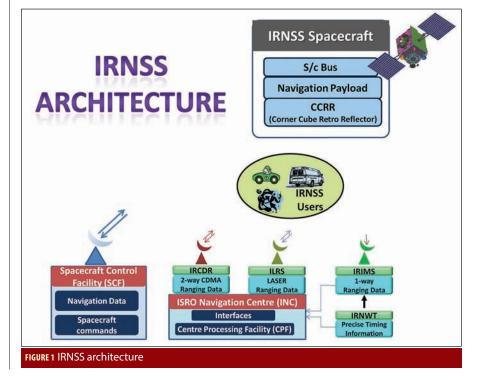
The satellite position is transmitted in terms of quasi-Keplerian elements and clock data in terms of polynomial coefficients. An alert flag, broadcast in bit number 26 of Subframes 1 and 2, indicates whether the satellite can be used for position computation. The IRNSS network time facility provides precise time information for orbit determination and clock offset computation and accurate timing service to user. The IRNWT is maintained within 50 nanoseconds with regard to Coordinated Universal Time (UTC). IRNWT-UTC offsets are provided in Subframes 3 and 4 within an uncertainty of 20 nanoseconds (2σ).

IRNSS Central Processing Facility

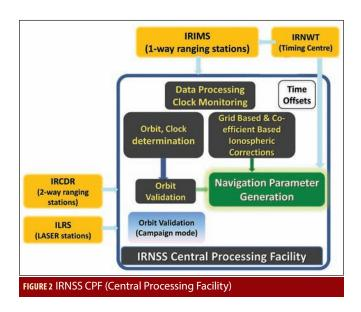
The primary objective of the CPF is to compute the primary and secondary navigation parameters, initialization of onboard time (clock), and monitoring of the onboard clock performance. The CPF also monitors the broadcast parameters in the range domain (in terms of *user equivalent range error* or UERE) and position domain (through user position computation at the reference stations).

Interfaces and Architecture. The time reference for the orbit and clock estimation process (OCEP) is provided by the precise timing facility (IRNWT). It also provides the IRNSS time offsets in relation to UTC and other GNSS system times. These offsets are generated as a part of secondary navigation parameters by the CPF. **Figure 2** shows the major interfaces and architecture of the IRNSS Central Processing Facility.

Orbit and Clock Estimation. The orbits and clocks of the IRNSS satellites are precisely estimated though the high-



FIRST POSITION FIX



quality measurements available from the IRIMS network of one-way ranging stations. These measurements are processed for detection of outliers, cycle slips, ambiguity fixing, and removal of atmospheric error prior to orbit and clock estimation.

The OCEP employs a "Master Clock" concept, wherein one of the IRIMS is driven by the IRNWT, which serves as the reference time for the orbit and clock determination. To strengthen the stability of the orbital arc, three-day measurements are processed through a batch filter to estimate the orbit and clock parameters.

Orbits determined using two-way ranging measurements from the IRCDRs are used for validation, prior to generation of navigation parameters. Orbits are precisely characterized using data from international laser ranging stations (ILRS), available in campaign mode. **Figure 3** shows the typical orbit

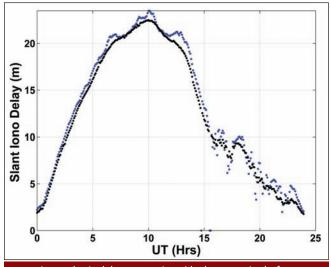
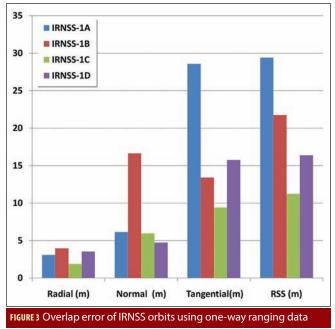


FIGURE 4 Ionospheric delay comparison (dual- versus single-frequency grid) on L5 over 24 hours



overlap errors for the four IRNSS satellites based on one-way ranging data.

lonospheric Corrections. Ionospheric effects on signal propagation is the largest error source for single-frequency IRNSS users operating on L5. IRNSS is the first independent navigation constellation to provide grid-based corrections for singlefrequency users, thereby providing comparable user position accuracies as dual-frequency receivers.

The ionospheric corrections are broadcasted every five minutes at predefined points that form a virtual five-by-fivedegree grid over the Indian region at 350 kilometers above the Earth surface. Moreover, as defined in the IRNSS SIS-ICD, an ionosphere error correction for single-frequency L5 users in the whole IRNSS service area is broadcasted through a set of eight coefficients (similar to the Klobuchar coefficients of GPS), which are valid over a day.

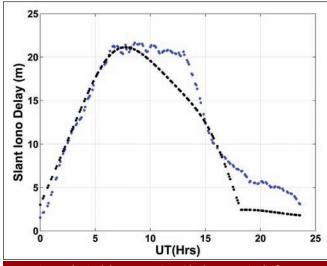
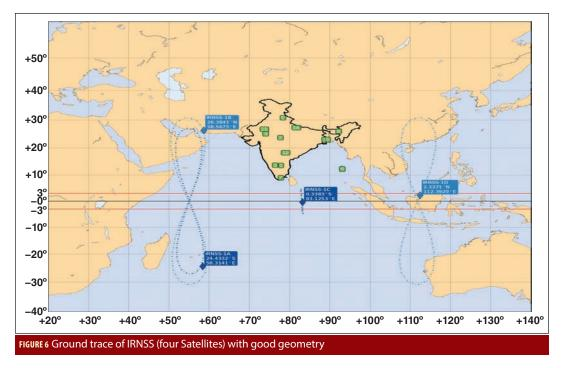


FIGURE 5 Ionospheric delay comparison (dual-versus single-frequency coefficient) on L5 over 24 hours



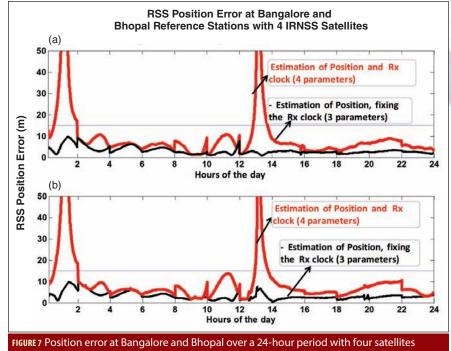


Figure 4 and **Figure 5** shows the total electron count (TEC) for a typical linesof-sight on L5 over the course of a day. Here, the grid-based and coefficient-based models are compared with TEC derived from dual-frequency measurements.

Demonstration of Position fix

IRNSS position accuracies derived from broadcast navigation parameters are continuously monitored using the receivers deployed across India. The position accuracy with the current four in-orbit satellites degrades for a short duration (twice a day), due to the satellite geometry with respect to the user (poor dilution of precision or DOP "hole"). **Figure 6** shows an instance with good geometry where position accuracy of less than 10 meters was achieved.

Figure 7 provides the position accuracy over the course of a day for receiv-

ers located at Bangalore (Figure 7a) and Bhopal (figure (7b) with respect to the known precise station co-coordinates with fours parameter (user receiver position and clock). On the other hand, three-parameter estimation, with receiver clock fixed, shows consistent accuracy throughout the day. The DOP hole will be mitigated after the launch of the fifth IRNSS Satellite and the position accuracy of less than 20 meters with dual-frequency receivers over India for 24 hours will be realized from then on.

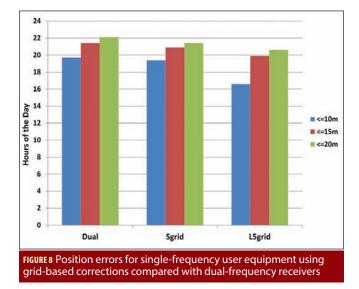
With the four satellites currently in orbit, by taking advantage of the gridbased or the coefficient-based ionospheric corrections, single-frequency users (on L5/S) can obtain positioning accuracy similar to that possible with dual-frequency receivers.

Figure 8 and **Figure 9** show the RSS position errors for single-frequency L5 and S-band receivers compared with dual-frequency receivers using, respectively, grid-based and coefficient-based ionospheric corrections. Single-frequency accuracies are expected to improve further with additional satellites in the constellation and additional IRIMS stations on the ground.

Conclusion

For the first time ever, the IRNSS proof of concept has been demonstrated as of

FIRST POSITION FIX



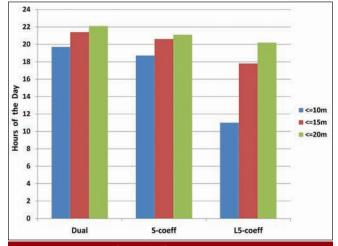


FIGURE 9 Position errors for single-frequency user equipment using coefficient-based corrections compared with dual-frequency receivers

April 30, 2015. IRNSS receivers across India have achieved position solutions relying only on IRNSS signals from four satellites (1A, 1B, 1C, and 1D). After the initial phase of operations, the alert flag for IRNSS-1D was reset on May 18, 2015, indicating that the satellite can be used for position fix along with the other three in orbit.

This achievement is a historic and significant milestone towards offering initial satellite navigation services from IRNSS demonstrating the position accuracy of better than 15 meters, 18 hours a day over India, as expected.

Acknowledgments

This article is made possible through the support and contributions from the members of the Space Navigation Group, ISRO Satellite Center. We also would like to acknowledge the scientists from the Satellite Navigation Program, Space Application Center, ISRO Telemetry Tracking and Tele-command Network, Space Segment team and Master Control Facility for their contributions in realizing the system.

Manufacturers

The results presented in this article are from the IRNSS reference receivers (IRIMS), which are G3 receivers from **NovAtel, Inc.,** Calgary, Alberta, Canada.

Authors



A. S. Ganeshan, received his master's degree in aerospace engineering from Indian Institute of Science, Bangalore. He has initiated and led several activities

such as space debris modelling, Indian Remote Sensing (IRS) position determination using GPS; re-entry, rendezvous, and docking, and planetary mission among others. He conceptualized the IRNSS regional constellation and has been leading the activities in its realization. Realization of the GPS-Aided Geo-Augmented Navigation (GAGAN) system has been yet another important accomplishment. Ganeshan is currently the program director for the ISRO Satellite Navigation Program, as well as the group director of the Space Navigation Group.



S. C. Ratnakara obtained his master's degree in Mathematics from Mysore University, Karnataka, India. He has been working in the fields of space debris

simulation, modelling and decay analysis, and IRS position determination using GPS and the satnav program of ISRO. He is the deputy project director for IRNSS and also heads the Space Navigation Group, leading the IRNSS navigation software team.



Nirmala Srinivasan obtained her master's degree in mathematics from the Indian Institute of Technology (IIT), Chennai. She heads the Navigation Simulation

and Modelling Section of the Space Navigation Group and is responsible for the ionospheric studies for GAGAN and IRNSS, IRNSS clock characterization, user algorithms, and constellation studies.



Babu Rajaram received his M.Tech in aerospace from IIT, Chennai. He is the head of the Navigation Determination and Optimization Section of the Space Navigation

Group and responsible for orbit and clock estimation, generation of primary navigation parameters, and characterization of two-way CDMA orbits for IRNSS.



Neetha Tirmal completed her M.S in software systems from the Birla Institute of Technology and Science (BITS) in Pilani, India. She heads the Navigation Data

Processing Section of the Space Navigation Group and is responsible for the interfaces, architecture, design, automation of the IRNSS Central Processing facility, and uplink of the navigation parameters to the IRNSS Satellites.



Kartik Anbalagan obtained his M.E. in avionics engineering from Anna University, Chennai. As a project manager for GAGAN– Indian Satellite Based Augmen-

tation System, he contributed to deploying and certifying the system. Presently he heads the Advanced Navigation Studies Section of the Space Navigation Group.